


Colliers Wood

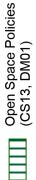
POLICIES MAP | PART OF MERTON' S LOCAL PLAN

SCALE 1:10,000



ENVIRONMENT

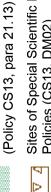




Green Corridors Policies (CS13, DM01)



Wandle Valley Regional Park 400m buffer Wandle Valley Regional Park Policies (CS5, CS13, DM01)



Sites of Special Scientific Interest Policies (CS13, DM02)



Sites of Importance for Nature Conservation Policies (CS13, DM02)



Local Nature Reserves Policies (CS13, DM02)



Flood risk between 0.1/100 and 1/100 Flood Risk Zone 2 (DMF1)

Flood risk 1/100 or more

Sites and Policies Plan | 207

Green Chains (CS13, DM01)

Listed Buildings Policies

Scheduled Ancient Monuments Policies (CS14, DMD4)



Conservation Areas Policies

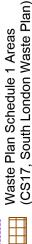


(CS14, DMD4)

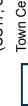
BUSINESS AND RETAIL



Strategic Industrial Location (CS12, DME1) Waste Plan Schedule 1 Areas



CS17, South London Waste Plan) Naste Plan Schedule 2 Areas



CS7, DMR1, DMR2 and DMR4) **Fown Centre Policies**

Neighbourhood Parades Policies

CS7, DMR1 and DMR4)



Primary Shopping Area Policies CS7, DMR2 and DMR4)



Wimbledon Central Shopping Frontage Policies (CS7, DMR4) Core Shopping Frontages Policies (CS7, DMR4) Secondary Shopping Frontages Policies (CS7, DMR4)

TRANSPORT

(CS18, CS19, CS20, DMT1, DMT2, DMT5) Sustainable Transport Corridor 01TN

Thameslink Streatham/Wimbledon/Sutton 02TN CS18, CS19, CS20, DMT1, DMT2, DMT4)

CS18, CS19, CS20, DMT1, DMT2, DMT4) Northern Line Underground 03TN **Crossrail II 04TN**

CS18, CS19, CS20, DMT1, DMT2, DMT4)

Safeguarded Land 05TN

CS18, CS19, CS20, DMT1, DMT2, DMT4)

Wimbledon to Morden/Sutton Tram 06TN (CS18, CS19, CS20, DMT1, DMT2, DMT4)

Willow Lane and Wandle Way Tram Stops 07TN

CS18, CS19, CS20, DMT1, DMT2, DMT4)

Road Junctions Improvements 11TN, 16TN, 18-21TN Crystal Palace to Wimbledon Tram 10TN (CS18, CS19, CS20, DMT1, DMT2, DMT4)

CS18, CS19, CS20, DMT1, DMT2, DMT5) Road Network Improvements 12-15TN

CS18, CS19, CS20, DMT1, DMT2, DMT5)



Cycle Hubs (CS18) Cycle Routes 22TN (New and Improvements) (CS18)

Existing Cycle Routes (CS18)

Cycle and Pedestrian Route/Bridge 23-24TN

CS18, CS19, CS20, DMT1, DMT2, DMT4) **Dual Track Tram 25TN**

